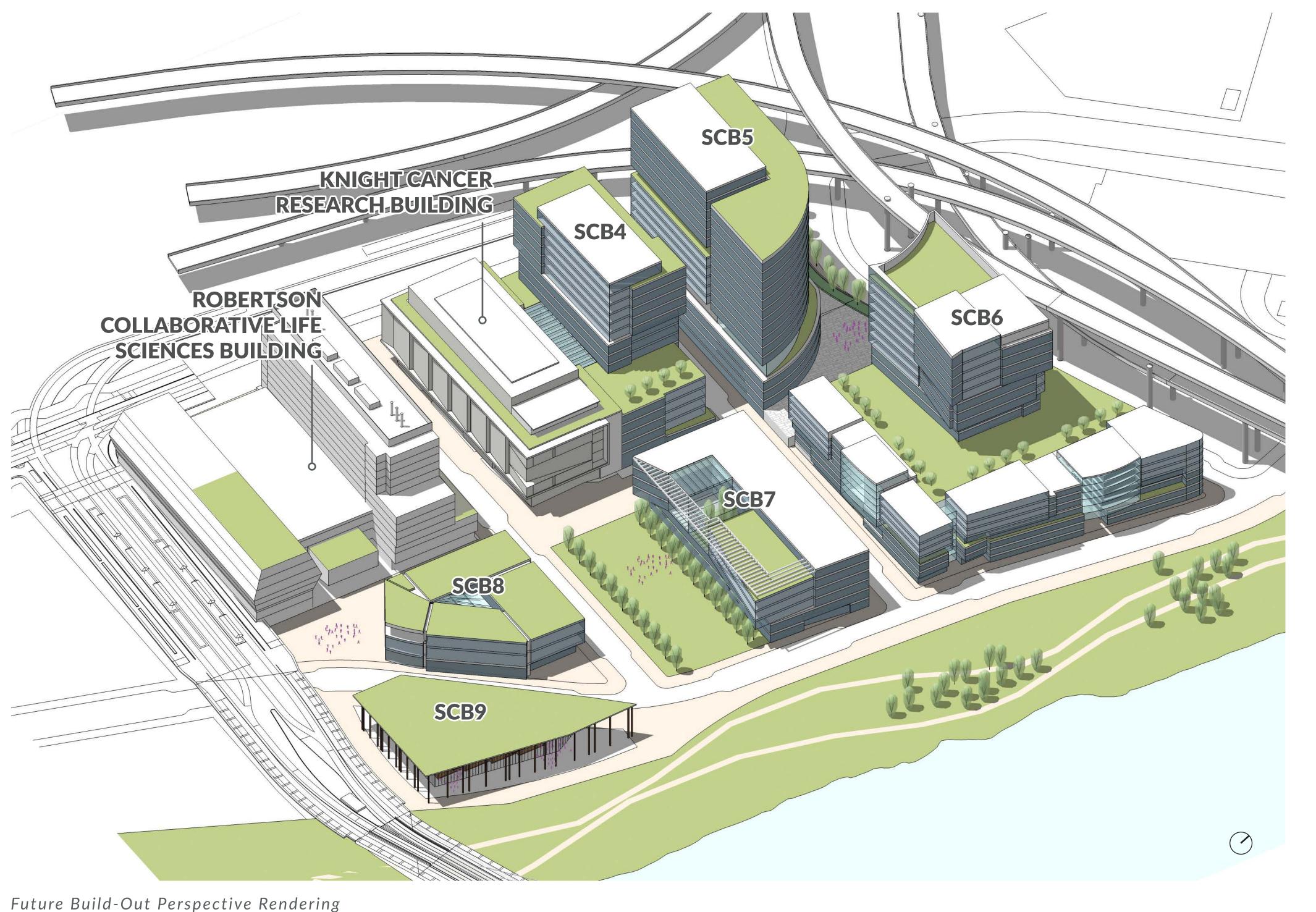


## SOUTH WATERFRONT

## 2017 SCHNITZER CAMPUS PLAN

OHSU's South Waterfront Schnitzer Campus Plan was developed as part of an internal process to understand the development potential as it relates to block size, site access, regulatory frameworks, and other conditions. These materials do not reflect approved projects, and are used to help inform ongoing planning processes.



Waterfront

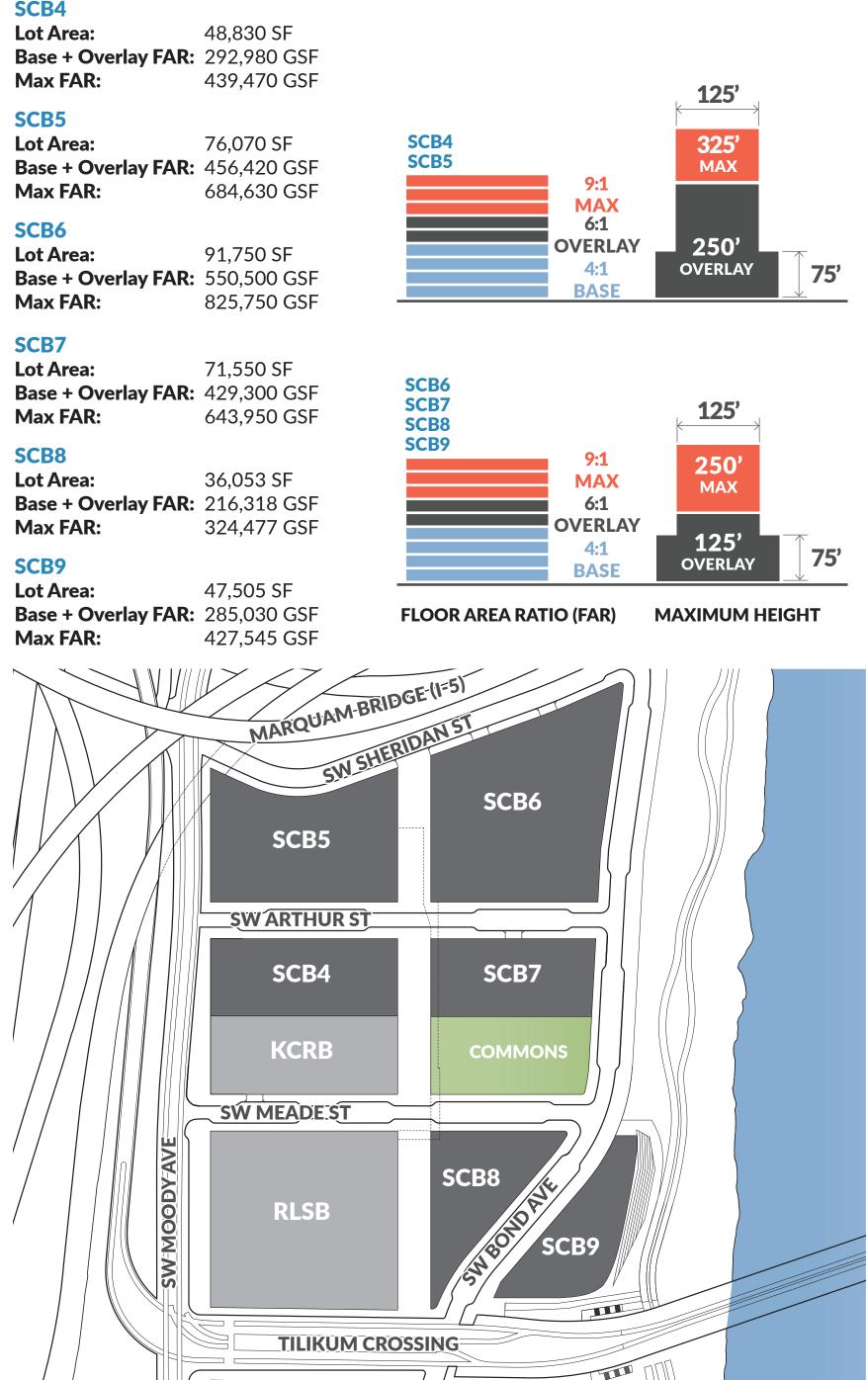
Greenway

2015

**Tilikum** 

Crossing

2015



+ substantial increase in

+ connects to tunnel

+ new loading dock

primary parking access

Sheridan St completion

dependent upon

parking

bike storage

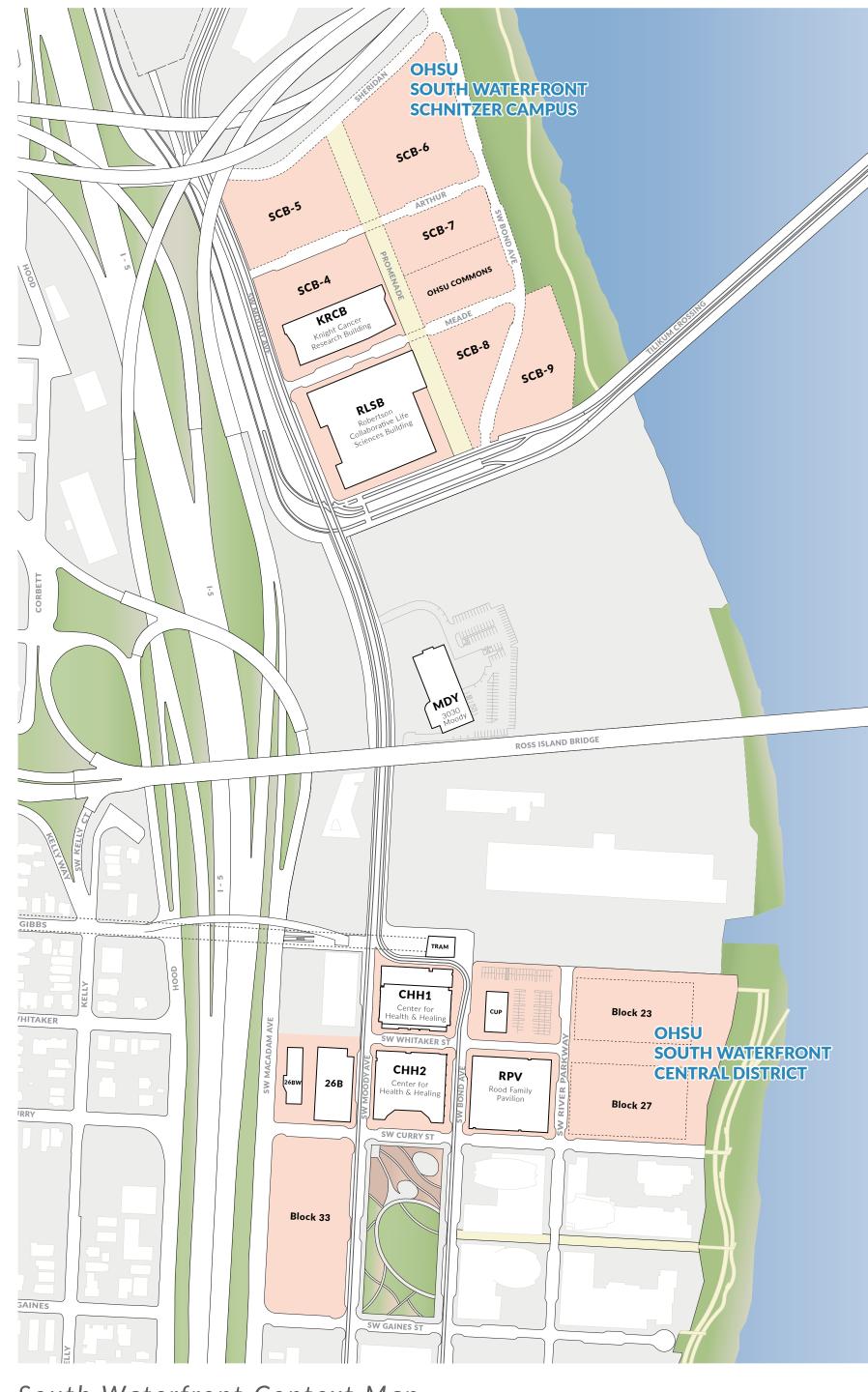
+ connects to tunnel

primary front door

dependent upon

completion

Promenade & Arthur St



— small site

primary front door

Ave. completion

dependent upon Bond

South Waterfront Context Map

+ on the river

Crossing

+ adjacent to Tilikum

primary front door

dependent upon

Ave. completion

Promenade & Bond



access off of Moody

primary parking and

upon Arthur St

completion

and Promenade

front door dependent

Ave

+ connects to tunnel &

+ houses CUP & support

+ access off of Moody

Sheridan St completion

dependent upon

loading dock

space

**TIMELINE** 

South Waterfront Schnitzer Campus

**Portland Aerial** 

2006

South Waterfront